











European Youth **ORIENTEERING** Championships

BULLETIN 2

1-4 July 2022 Salgótarján **HUNGARY**

ORGANISERS

Nógrád County City of Salgótarján

Salgótarjáni Dornyay SE





ORGANISING COMMITTEE

Hungarian Orienteering Federation

Balassagyarmati Balassi Bálint KSE

Event Director

Tibor Sramkó sramko.tibor61@gmail.com



Technical Director

Event Secretary

CONTACTS

eyoc2022.hu

info@eyoc2022.hu

Friday, 1st July 2022 – Monday, 4th July 2022

EVENT DATES

Gábor Kovács gabor.kovacs@eyoc2022.hu

Róbert Goldmann robert.goldmann@eyoc2022.hu



IOF Senior Event Adviser IOF Assistant Event Adviser National Controller

EVENT CONTROLLERS

Jan Fiala (CZE) Roman Zbranek (CZE) Máté Bereczki (HUN)



EVENT VENUE

The European Youth Orienteering Championships 2022 will be held in Salgótarján.

Salgótarján is the capital of Nógrád County, in Northern Hungary. It's located at the foot of the Karancs mountain, in the Cserhát hills, 250 meters above sea level, 120 km north-east from Budapest, and 10 km south of the border with Slovakia. Salgótarján is surrounded by beautiful forests and hills topped with castle ruins. The town already existed in the Middle Ages, but information on it is scarce possibly because it was a small settlement. The word *salgó* means "shining" in Old Hungarian, while *Tarján* was the name of one of the Hungarian tribes conquering the area.

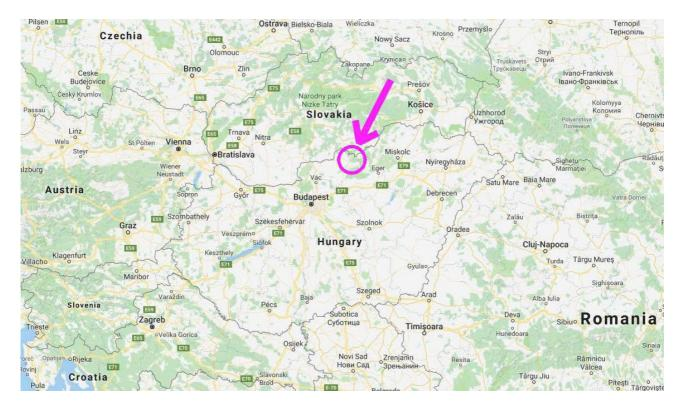
Real development came in the mid-19th century, when a coal mine was opened nearby. The job opportunities provided by the mine and the developing industry began to attract people. The village grew quickly and was granted town status in 1922. Today visitors can see the remains of the mining industry by visiting the Mine Museum. In 1950, Salgótarján became the capital of Nógrád county. In the next twenty years, several villages were annexed to the growing city. The coal mines closed years ago. The population is around 34.000 today.

EVENT CENTRE

Salgótarján Sportcentrum, 3100 Salgótarján, Losonci út 48.111730, 19.809037 phone: +36 20 392 9812 e-mail: info@eyoc2022.hu Accreditation of the teams will be organised in the Event Centre.



DISTANCES & GENERAL MAP



Nearest international airports to Salgótarján:

110 km from Budapest, Hungary
180 km from Košice, Slovakia
230 km from Debrecen, Hungary
290 km from Bratislava, Slovakia
320 km from Cracow, Poland
370 km from Vienna, Austria

CLIMATE

First week of July in northern Hungary is moderately warm, with average temperatures between 20°C and 23°C, while maximum temperatures up to 30°C are possible. July is one of the rainiest months of the year with an average of 8 rainy days and an average monthly rainfall amount of 60 mms in Salgótarján. As Salgótarján is surrounded by steep hills and forests, temperatures will feel less extreme.



DAY-BY-DAY PROGRAMME

30.06.2022 Thursday	14.00-22.00	Arrival, registration		
	10.00-14.00	Arrival, registration		
	10.00-16.00	Forest model event		
01.07.2022	14.00	Nominal entries to start groups for Long Distance		
Friday	15.00-16.00	Sprint and technical model event		
	18.00-18.30	Team Officials' Meeting (online)		
	19.00-20.00	Dinner at the accommodation		
	6.30-9.00	Breakfast at the accommodation		
	10.00-14.30	Long Distance competition (first start at 10.00)		
	13.00-15.00	Cold lunch at the arena		
02.07.2022	14.30	Flower Ceremony		
Saturday	15.30	Nominal entries to start groups for Sprint		
	18.00-18.30	Team Officials' Meeting (online)		
	19.00	Opening Ceremony & Prize-giving Ceremony Long		
	19.30-22.00	Friendship party + dinner at the EC, disco		
	7.00-9.00	Breakfast at the accommodation		
	11.00-13.30	Lunch at the accommodation		
03.07.2022	15.00-17.00	Sprint competition (first start at 15.00)		
Sunday	17.30	Prize-giving Ceremony Sprint		
Sunday	18.30	Nominal entries and running order for Relay		
	19.00-19.30	Team Officials' Meeting (online)		
	19.30-20.30	Dinner at the accommodation		
04.07.2022 Monday	6.30-8.30	Breakfast at the accommodation		
	10.00-13.00	Relay competition (first start at 10.00)		
	12.00-13.30	Cold lunch at the arena		
	13.00	Prize-giving Ceremony Relay & Closing Ceremony		
	14.00	Departure		

COMPETITION RULES

The Competition Rules for IOF Foot Orienteering Events (version valid from 1st January 2022) shall be applied to participation in the European Youth Orienteering Championships 2022.

Competitors representing member Federations of the IOF, defined by the International Olympic Committee as belonging to the European continent, can compete in EYOC. Competitors representing other member Federations of the IOF can participate in EYOC but will not be eligible for European titles, medals or diplomas.

With regards to the IOF Council's decision, Russian and Belarusian orienteering athletes are currently not allowed to participate at EYOC 2022. More information available at https://orienteering.sport/faq-suspended-members/

CLASSES AND RESTRICTIONS

W16	women born 2006 or later
W18	women born 2004 or later
M16	men born 2006 or later
M18	men born 2004 or later

Each country may enter a maximum number of 4 competitors in each class and one relay team/class. All participants must be full passport holding citizens of the country they are representing.

Maximum number of officials per team is not limited.



TERRAINS



Medium to big hillsides and valleys between 250-480 m asl with a lot of point features (stones, pits, etc.). Some areas with intricate land forms: valleys, re-entrants and spurs. Beech and oak forest, with only a few open areas. Some dense areas with thickets. Runnability and visibility varies between very good and moderate. Medium density of roads and paths. Typical objects of old mining may occur.

Previous map from 2006 and 2009 is part of this bulletin.





Hilly urban terrain between 250-330 m asl: mainly built-up urban areas and parks. Hillsides with varying steepness and terraces. Excellent runnability and visibility. Dense network of roads and paths. Artificial stone walls between the blocks of flats.

Previous map from 2010 is part of this bulletin.





Medium hillsides and valleys between 380-500 m asl with a lot of point features (mainly mining objects). Some areas with intricate land forms. Beech and pine forest, mostly with good runnability and visibility. Some open areas and some dense areas with thickets. Dense network of roads and paths.

Previous map from 2008 is part of this bulletin.



MAPS

Long: scale 1:10 000, e=5m, according to ISOM2017-2 – new map

Sprint: scale 1:4 000, e=2.5m, according to ISSprOM 2019-2 – new map

Relay: scale 1:10 000, e=5m, according to ISOM2017-2 – new map

Mapmakers: Nándor Vancsik, Zoltán Dénes

EMBARGOED AND TRAINING AREAS

Visit our **Google map** to see all embargoed and training areas.

https://www.google.com/maps/d/edit?mid=1mEeR0YuOwNMGIvaCQJkbMUxgarv9po3H&usp= sharing

Embargoed area for Long Distance and Relay:



The embargoed area for the Long Distance and the Relay competitions – indicated with red colour: Competitors, team officials, and other persons, who, through knowledge of the terrain may influence the results of the competition, are not allowed to enter these embargoed areas.

Green line through the embargoed area: It is allowed to cross the forbidden area using this road.



Embargoed area for Sprint:



The embargoed area for Sprint – indicated with orange colour – are permitted for access for competitors, team officials and other persons but may not be used for orienteering trainings or route choice testing. It is prohibited to stay there with a map, to orienteer (reconnoitre) through the embargoed area or to test route choices running or walking. No organised orienteering of any kind may take place in these embargoed area until after EYOC 2022. New regulations (full embargo) will be in effect on the competition day, described in detail in Bulletin 3.



COURSE DATA

	cla	SS	estimated winning time	length (km)	climb (m)	controls	refreshments
	W16		40 mins	5,4	255	12	1
	W18		45 mins	6,6	340	14	2
	M	L6	45 mins	6,7	320	16	2
LONG	M18		50 mins	7,7	390	20	2
	W16		10 mins	2,6*	65	16	
SPRINT	W18		11 mins	2,8*	75	16	
	M16		10 mins	3,2*	83	16	
	M18		12 mins	3,4*	85	19	
	W16 1-2 3	1-2	75 mins	3,1	150	15	1
		3		3,3	190	17	1
	W18	1-2	90 mins	3,8	230	17	1
		3		4,2	260	21	1
RELAY	M16	1-2	90 mins	4,0	220	17	1
	MIO	3		4,3	235	20	1
	M18	1-2	105 mins	4,8	220	21	1
		3	102 111112	5,5	300	25	1
	Mix	1-2	75 mins	2,9	130	13	1
	МИХ	3		3,4	160	15	1

*: IOF Competition Rule 16.3: The course lengths shall be given as the length of the straight line from the start via the controls to the finish deviating for, and only for, physically impassable obstructions (high fences, lakes, impassable cliffs etc.), prohibited areas and marked routes.

PUNCHING SYSTEM

SportIdent Air+ punching system will be used in all races. The use of SIAC cards is mandatory. We recommend that the competitors use their own SIAC cards.

If you use own SIAC card, please check the battery before the EYOC at the following link: https://www.sportident.com/siacservice/

If the check's result shows that battery replace is required please do that even in May or June at your country's SportIdent dealer.

The organiser will provide SIAC cards on request – please indicate upon making the entries. Hire costs $10 \notin$ card for the whole EYOC.

ENTRIES

Preliminary entry deadline:

2nd May 2022. Preliminary entry includes countries' estimated number of competitors in each class and total number of team officials.

Payment deadline:

23rd May 2022. After the preliminary entry deadline, all entered Federations will receive an invoice with the payment details.

Team names deadline:

21st June 2022.

Payment surcharge:


According to IOF Competition Rule 7.4.

3rd May to 21st June: surcharge 20% on new entries and withdrawals receive an 80% refund.

22nd June to 27th June: surcharge of 50% on new entries, withdrawals receive a 50% refund. Name changes in this period cost 10 €.

As per IOF Competition Rule 7.9., (If the event (or part of the event) has to be cancelled due to reasons outside of the organiser's control e.g. weather conditions, destruction of terrain, the organiser may retain a minimum proportion of the entry fee in order to cover committed costs.).

All entries should be submitted through IOF Eventor: https://eventor.orienteering.org/Events/Show/7163



ENTRY PACKAGES

- A 220 €/participant (competitor or team official) in accommodation A
- **B** 190 €/participant (competitor or team official) in accommodation B
- **C** 160 €/participant (competitor or team official) in accommodation C

Extra night with full board for a day (ordered until 2nd May)

- **A** 50€ / participant/ night
- **B** 35€ / participant/ night
- **C** 20€ / participant/ night

+20% surcharge 3rd May to 21st June

+50% surcharge 22nd June to 27th June

ACCOMMODATION DETAILS



С

1-4 bed hotel rooms with own bathroom (limited number of places available – first come, first served)

4 bed student dormitory rooms with shared bathrooms

hard floor in gym with own sleeping equipment and shared bathrooms

More details will be published after the Team Size Deadline (2nd May). Accommodation will be confirmed for every National Team separately.

FOOD

Food service during official programme (except indicated otherwise) will be provided at the accommodation places. Packed cold lunch will be provided in the arenas.

We can provide vegetarian food during EYOC on request. With any special request, please contact info@eyoc2022.hu

Entry fee includes:

- Start fee for all three EYOC competitions
- Model events
- Accommodation between 1st-4th July (3 nights)
- Full board from dinner on 1st July until lunch on 4th July (only entry packages A and B)
- Cold lunches on 2nd, 3rd and 4th July (only entry package C)

Entry fee DOES NOT include:

- Cost of local transport
- Cost of extra nights and extra meals
- Hiring of SIAC (SI Air+) cards

Note:

If a team wants to stay in an accommodation not provided by the organiser (and outside the embargoed areas), they must order and pay for the entry package "C".

TRANSPORT

Teams are recommended to use their own transport throughout the competition, including getting to the start areas. Organisers provide transportation during the official programme of EYOC only on special request. For costs and details, please contact info@eyoc2022.hu

VISA

Please check the following link with a list of citizens of countries, who need visa to enter Hungary: https://konzuliszolgalat.kormany.hu/en

COVID-19

In case the COVID-19 pandemic still requires it, the full list of the necessary restrictions compared to normal circumstances will be available in a special Covid Bulletin.

PUBLIC EVENT

A public event (Multinavigátor Salgó Cup) will be organised on the weekend of EYOC2022 with two middle distance competitions during the weekend.

Invitation of the public event will be published until 20th May 2022.

Programme	02.07.2022.	14:30	E1 – mass start middle distance race		
	Saturday	14.30	free order in classes A, B and Br (B short)		
	03.07.2022.	10:00	E2 – 35-minute urban sprint race		
	Sunday	10.00			
Venues,			n the 20 km vicinity of Salgótarján, partly on the		
embargoed	embargoed terrains of the EYOC2022. The exact locations will be given in				
areas	the Bulletin of the public event, which will be published on 29th June 2022.				

HEALTH INSURANCE

The Event Organiser will not bear any responsibility related to the cost of medical services for the participants. Each Federation is responsible for the health insurance of all their delegates.

NEXT BULLETIN

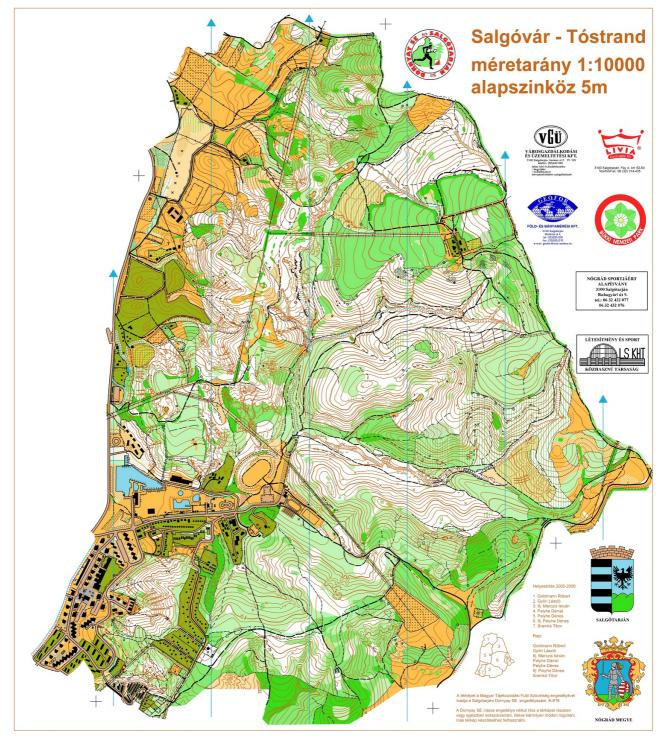
Bulletin 3 will be published on 29th June 2022.



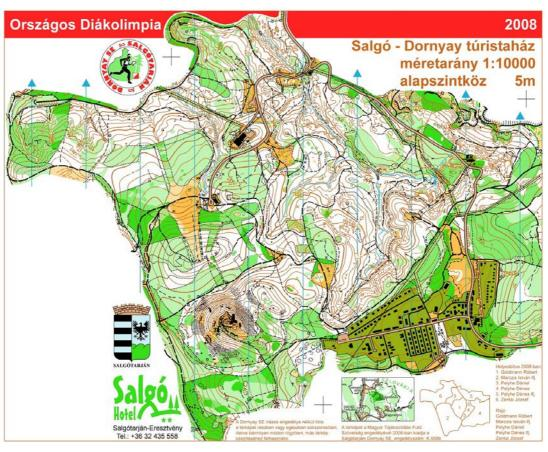
PREVIOUS MAPS OF EMBARGOED AREAS

Long Distance and Relay: Beszermény-Eresztvény

https://drive.google.com/file/d/1rApyjPErfV_gwvd8b3i4xt-vNhWusrl_/view



Long Distance and Relay: Beszermény-Eresztvény



https://drive.google.com/file/d/1Wv89nkDTZShSZ2ADYZ_axTGjUNTN7Q1t/view

https://drive.google.com/file/d/10MRJDzFT0_JaDF5lEv6XbdHuH7JAOJ8z/view



Sprint: Salgótarján-Belváros

https://drive.google.com/file/d/1TOK6yqoM3x8FAWxhowB2VT1itF2cr3ia/view

